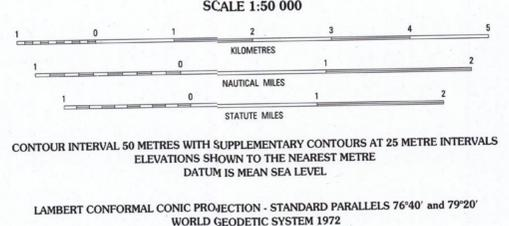
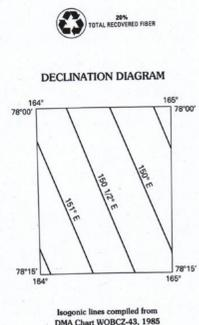


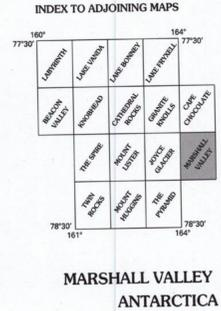
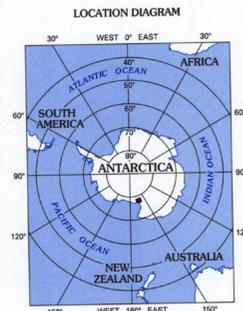
Produced by the U.S. Geological Survey and Land Information New Zealand in cooperation with the U.S. National Science Foundation
Control by U.S. Geological Survey and Terralink NZ Limited
Compilation by photogrammetric methods by Terralink NZ Limited from aerial photographs taken by U.S. Navy 1983
Cartography by Terralink NZ Limited
Map edited 1995
Names approved by the U.S. Board on Geographic Names or New Zealand Geographic Board
Absence of crevasse symbol does not necessarily indicate a crevasse-free area

LEGEND

Ice-free area	Ice area	Crevasse
Moraine	Meltwater lake	Melt stream
Contour lines	Escarpment	Coastline under ice
Ice-free coastline	Fast or bay ice	Iceberg



FOR SALE BY THE U.S. GEOLOGICAL SURVEY P.O. BOX 25286, DENVER, COLORADO, 80225
UNITED STATES OF AMERICA AND ANTARCTICA NEW ZEALAND, CHRISTCHURCH, NEW ZEALAND



ISBN 0-107-34224-X
9 780107 342248