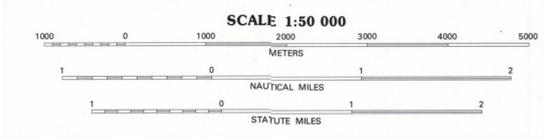
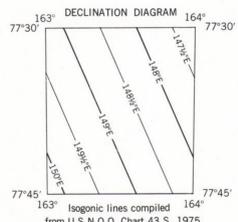


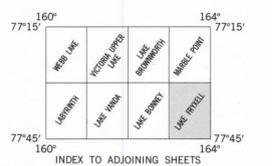
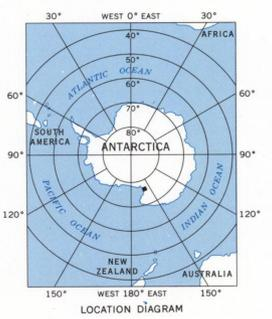


Mapped, edited, and published by the U. S. Geological Survey in cooperation with the National Science Foundation
Control by U. S. Geological Survey
Compiled in 1975 by photogrammetric methods from U. S. Navy aerial photographs taken 1970
Names approved by U. S. Board on Geographic Names
Absence of crevasse symbol does not necessarily indicate a crevasse-free area



CONTOUR INTERVAL 50 METERS WITH SUPPLEMENTARY CONTOURS AT 25 METER INTERVALS
DATUM IS MEAN SEA LEVEL
LAMBERT CONFORMAL CONIC PROJECTION—STANDARD PARALLELS 76°40' AND 79°20'

FOR SALE BY U. S. GEOLOGICAL SURVEY, RESTON, VIRGINIA 22092



LAKE FRYXELL
ANTARCTICA
S7730-E16300/0.25X1